Overview of the Conservation Efforts Database

Presented by: Kathy Hollar, US FWS Justin Welty, USGS



Today's Agenda

- CED Overview Kathy Hollar
- Registering Process Kathy Hollar
- Live Demo of Project Entry Justin Welty
- Plan Entry Kathy Hollar
- Batch Uploads Justin Welty
- Questions All



CED Overview – What is it?

- Web-based, geospatial components
- Collects information on the plans and projects to conserve greater sage-grouse from 2009 to present
- Conservation plans, individual projects, tabular data from large data sets, spatial data, and documentation of the data sources can all be entered in the CED
- Housed on the data sharing platform, LC Map (aka ScienceBase)

CED Overview

Easy to use

- No GIS skills are required
- USGS programmers are available to help with batch uploads
- User Guide and Help Document

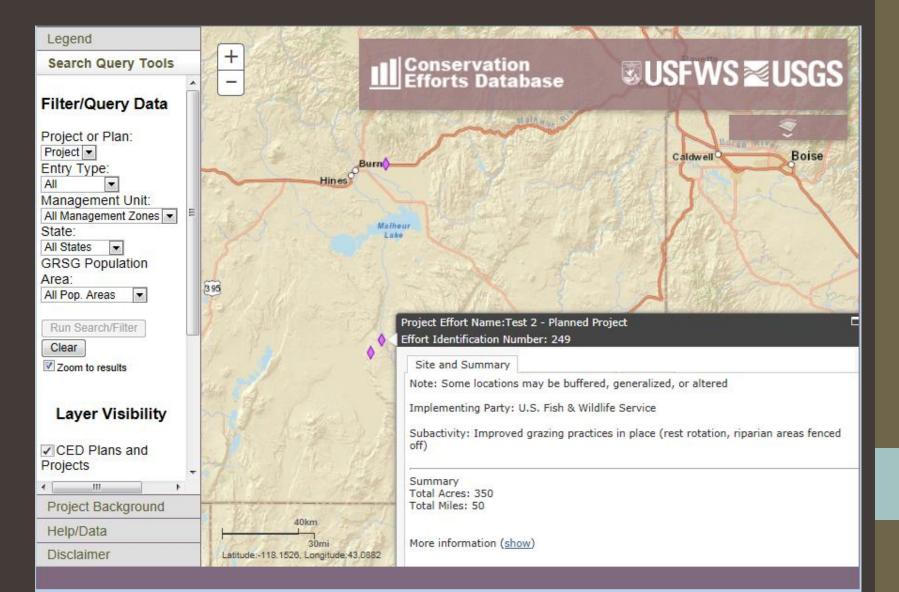
Secure

- Agencies/organizations establish gatekeepers
- Designated "approving officials" will allow for quality control and oversight by agency partners

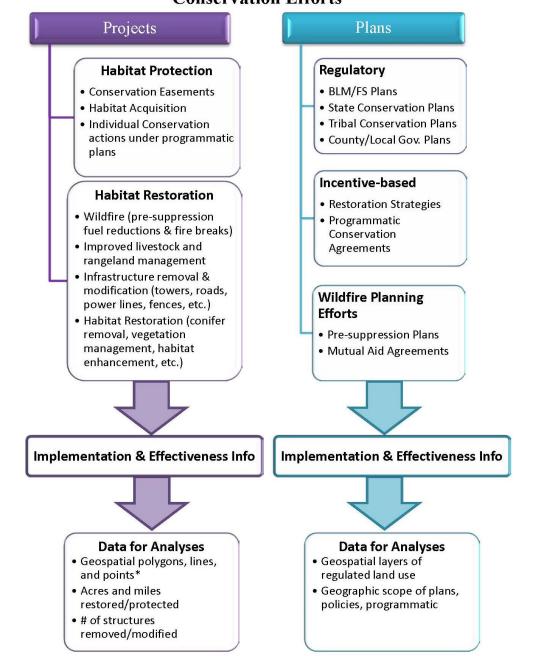
Transparent

- Information on the CED will become part of the public record and subject FOIA
- Viewable map of approved projects

CED Overview



Conservation Efforts



 ${}^{m{*}}$ geospatial data will be buffered to protect personally identifiable information

Overview Questions?



CED Registration Process

- Pre-Registration for Agency Control
 - Participating Agencies/Organization determine
 - What info they want to provide
 - How they want to provide it Batch Upload or Individual Project Entry
 - Who will provide the info
 - Who will run QA/QC on the info
 - Who can modify CED records
- Registration
 - User name, Password, generate link to activate account
 - Select Agency, Field Office, Approving Official

CED Registration Process

Conservation Efforts Database

SUSFWS

FOCUS SPECIES ABOUT CED FAQ HELP HOME

Welcome

All fields with an * are required!

Users must complete the profile, click 'EMAIL APPROVING OFFICIAL', and be approved before data entry can begin. Hover over field labels to display tool tips when available (Approving Official and Date Approved currently).

NOTE: Individuals working for agencies or organizations that have not yet provided their list of approving officials will be allowed demonstration access only. Please select your agency to determine if your agency has supplied offices and approving officials for our records.

If agency offices exist within the CED but no approving officials exist users will automatically default to Kathy Hollar as their approving official.

FMAIL	APPROVING OFFICIAL) (SA
	ALL ROVING OFFICIAL		07

	S	A١	/E	Ρ	R	0	F	IL
1								

CONTACT INFORMATION	
First Name* Last Name*	
Email Address* kathy_hollar@fws.gov Phone Number*	L.
Agency* National Park Service	
Field Office* DEMONSTRATION USER ACCESS ONLY, NA, NA •	
Approving Official* Kathy Hollar, User: kathyhollar, Agency: U.S. Fish and Wildlife Service •	
Date User Approved	
TERMS OF THE AGREEMENT* The information, documents, and other materials (collectively, "information") you submit to this website will become part of the	



SAGE-GROUSE (
ENT
BATCH U
QUE
SUMM
INTERA
USEF

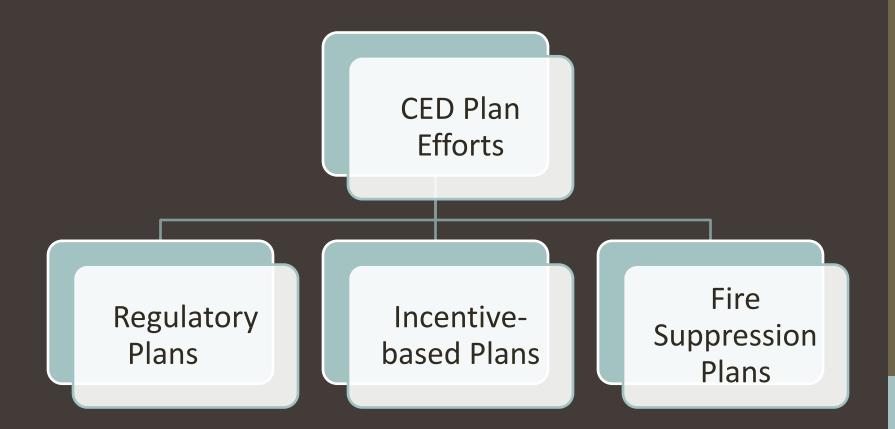
CHANGE						
	 C	Н	Δ	Ν	G	1

110 Fish & Wildlife Demised 110 Ocelesient Oursey Constract Up

Registration Questions?



CED Plan Information



CED Plan Information

Request: Threat-specific records for each threat addressed in conservation plans

- How the does the plan addresses the suggested COT Report Conservation Objectives
- Policies/regulations/ordinances to prevent/minimize/ameliorate the threat
- Funding source(s) and funding plan
- Obstacles to full implementation of the plan
- Successes in implementing the plan to date
- Implementation plan for the next five years
- Effectiveness monitoring Plans
- Upload relevant documents

Plan Information Questions?

